



Figure 2: Street Design and Treatment

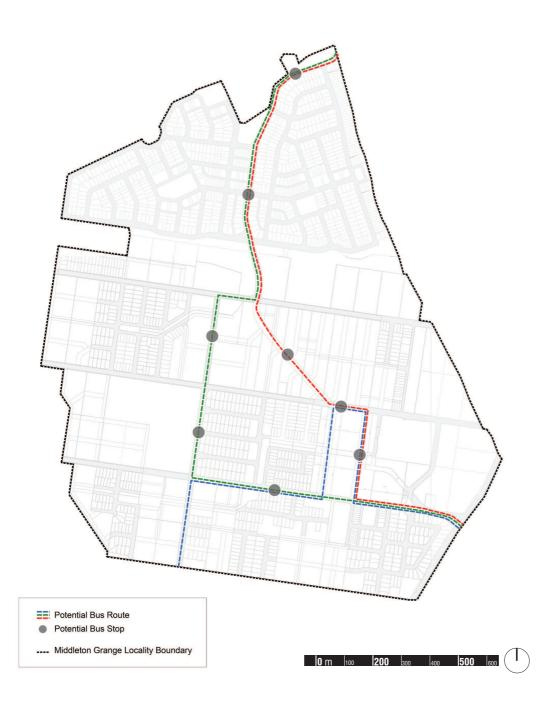


Figure 5: Bus Routes and Bus Stops

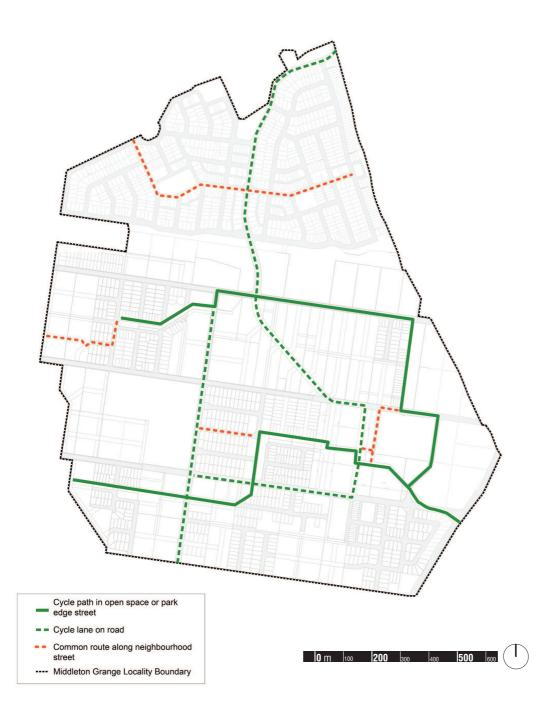


Figure 6: Cycle Paths

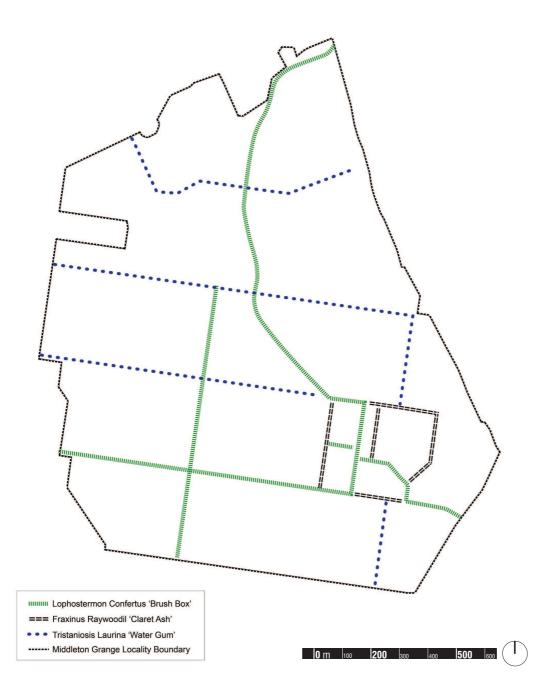


Figure 7: Street Trees

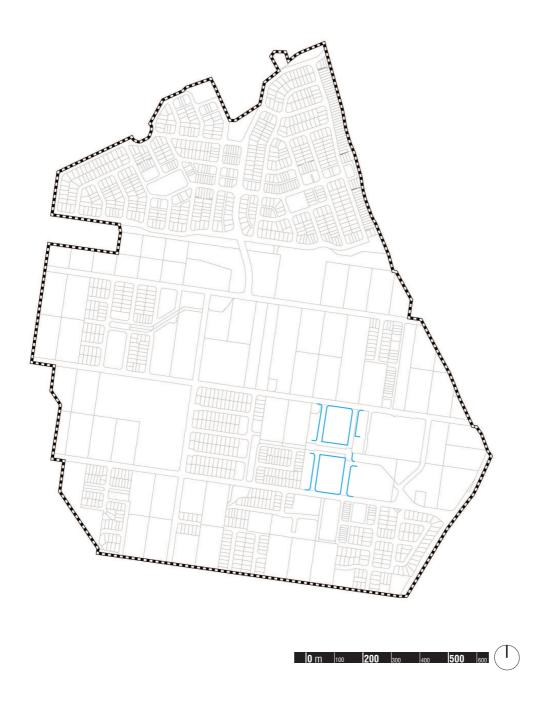


Figure 8: Active Street Frontages





Figure 2: Street Design and Treatment

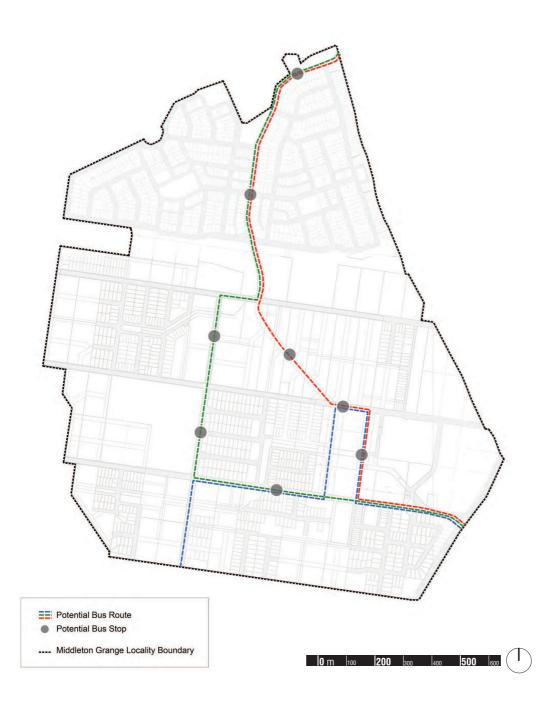


Figure 5: Bus Routes and Bus Stops

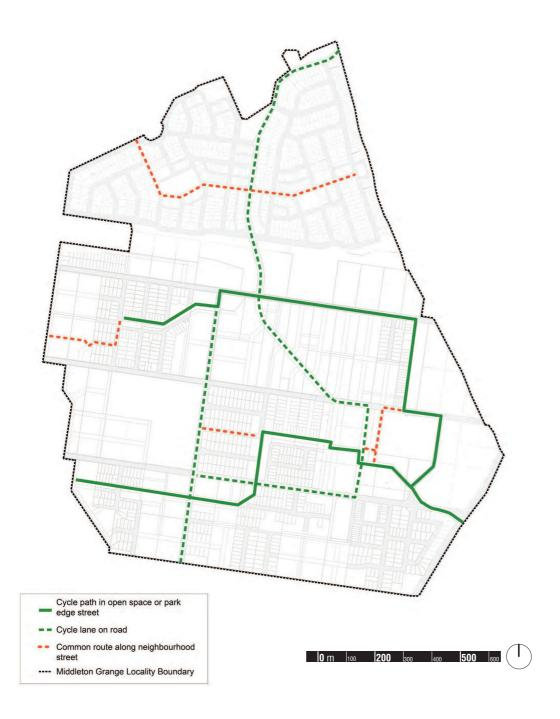


Figure 6: Cycle Paths

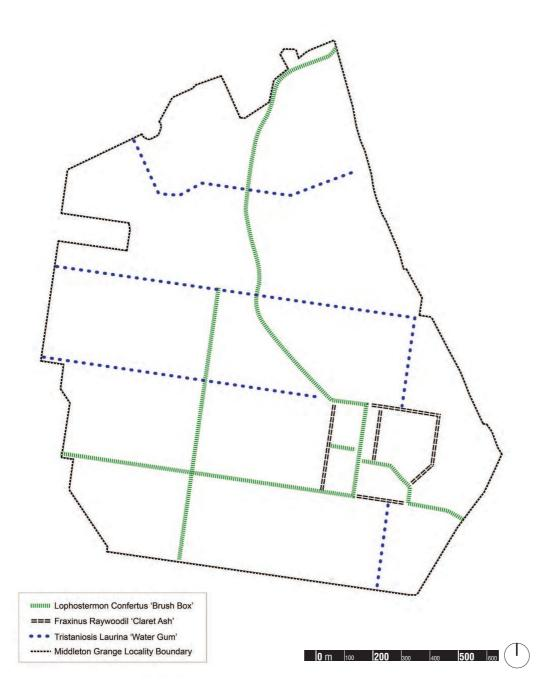


Figure 7: Street Trees

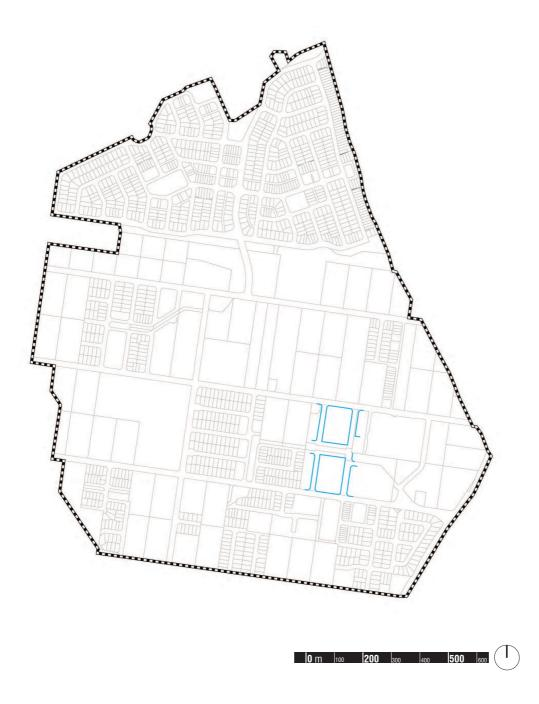
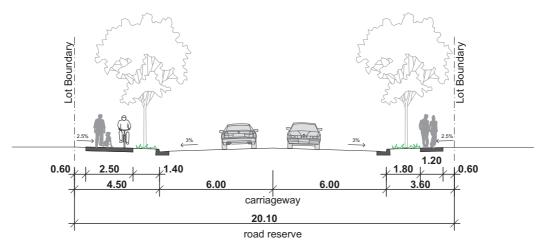
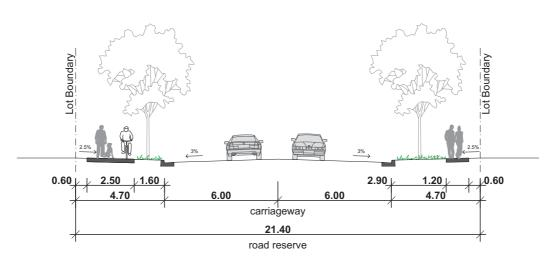


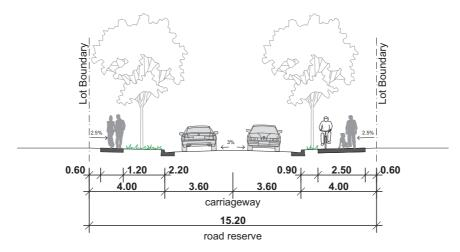
Figure 8: Active Street Frontages



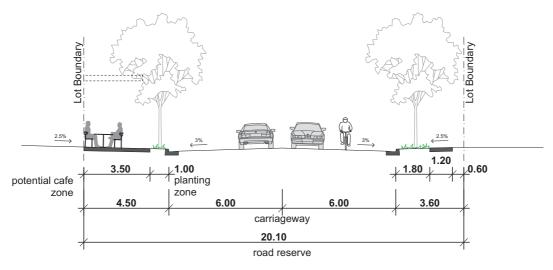
Road Number 1, 2 & 11



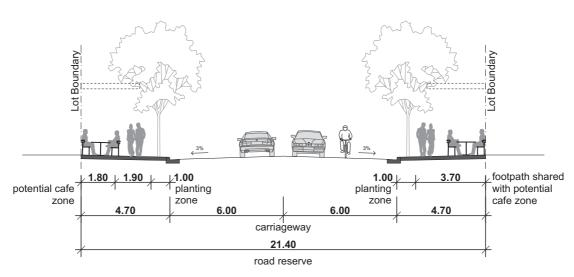
Collector Road



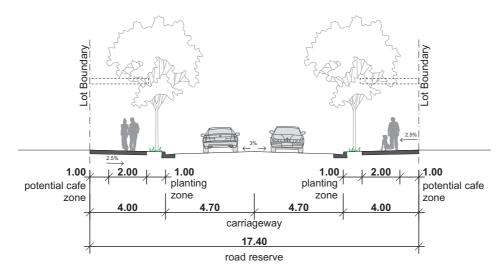
Road 9



Typical Town Centre Edge Street with Active Frontage



Town Centre Street with Active Frontages



Local Access Street Type 1 with Active Street Frontages